

Skagit Land Trust





Annual Report 2013









SAVING LAND FOR TOMORROW

Board of Directors

April 1, 2012 - March 31, 2013

Brenda Cunningham, President Mount Vernon

Sara Young, Vice President Mount Vernon

Janice Martin, Secretary Bow

John Hunt, Treasurer Anacortes

Bob Boudinot Mount Vernon

Ron Feld, Governance Chair Mount Vernon

Carolyn Gastellum Anacortes

Steven H. Johnson, Stewardship Chair Mount Vernon

Karen Krub, Conservation Chair La Conner

Rusty Kuntze, Development Chair Bayview

Mark Linnemann Guemes Island

Curtis A. Miller, Public Policy Chair Fir Island

Barbara Trask Concrete

Russ Weiser **Edison**

Keith Wiggers, Facilities Chair Burlington

Hikers enjoy the new sign on

the guemes mountain trail,

telling the amazing story of

the community collaboration

that protected guemes

Staff

Molly Doran

Executive Director

Martha Bray Conservation Director

Michael Kirshenbaum

Stewardship Director

Jane Zillig Land Specialist

Lvnne Jordan Development & Communications Director

Diane Bednarz Publications & Administration

Regina Wandler Stewardship Assistant

Kari Odden GIS Specialist/ Conservation Planner

Maya Cough-Schulze **AmeriCorps**

Fonda Downs Auction Director (2012-13)

General Counsel Bradford E. Furlong, P.S.

Editor: Molly Doran Managing Editor: Diane Bednarz Illustrations: Brenda Cunningham

Thank You to Our Members Who Serve on Committees

Scott Andrews - Public Policy Glenn Bordner - Governance Hal Lee - Facilities & Stewardship Rick Machin - Stewardship Liz McNett Crowl - Development & Communications

Carl Molesworth - Public Policy

Marlene Moore - Development & Communications & Accreditatiion

David Scott - Investment

Stan Zyskowski - Stewardship & Investment

On the cover, thank you to our amazing group of members and volunteers! (top left to right:) a trust conservation luncheon, birding at barney lake; amphibian survey at barney lake, photo: christine farrow. (middle top left to right:) new sign at guemes island trail; washington trail association work party on guemes mt; (bottom middle left to right): volunteers removing tree protectors at kosbab; motheranddaughterwandleratdaycreekforesttree planting; member john tursi receiving the blue heron award at this years annual meeting. (bottom, left to right) a jollysteward committee visit to a conservation easementoncypressisland; russdaltonputsupanew sign at the barr creek trailhead; oak harbor students help plant trees at day creek at a partner planting withskagitfisheriesenhancement group, photo: lucy degrace.

(backcover) Barney Lake

Printed by Premier Graphics on 100% pc paper



Thank You!

Volunteer Land Stewards

- Lloyd Brown Mud Lake
- Brenda Cunningham & Tim Manns -Barney Lake
- Ned Currence Utopia
- Russ Dalton Barr Creek
- John Day Tope Ryan
- John Freeman Grandy Creek
- Jim Fukuyma Day Creek Kosbab
- Ed & Carolyn Gastellum, Kit Harma, Ian Woofenden – Guemes Mountain
- Pete & Dorothy Haase Samish River - Ochs
- Jim Johnson Cumberland Creek
- Hal Lee Day Creek Slough & Minkler Lake
- Tom Mayes & Tamara Thomas Sumner Lake
- Anne & Jack Middleton Samish Island / Squires
- Heidi Nichols Green Road Marsh
- Jim Owens Butler Creek
- Sally & Bill Pfeifer Pressentin Ranch
- Dick Raisler Lyman Slough
- Steffany Raynes & Lin Skavdahl Hurn Field
- Jim & LaVerne Scheltens March Point
- Stan Zyskowski Day Creek Berquist & Day Creek Forest

mountain.

FROM THE PRESIDENT & EXECUTIVE DIRECTOR



Dear Members and Partners,

Whether you live or work in or visit Skagit County, you know we are fortunate to be the guardians of a spectacular corner of the world. Not only is the landscape varied and beautiful, but we are accomplishing land conservation in the green heartland between the rapidly growing metropolitan areas of Seattle and Vancouver BC. So it is no wonder that we feel a sense of urgency to save land alongside our sense of amazement.

Thanks to each of you and your generosity and concern, in the past year we made excellent progress on our land conservation journey. With your help we purchased six properties for conservation and facilitated more transactions for partners. 334 acres of land were conserved through these projects including the greatly expanded protection of Barney Lake (pictured below). Our expert conservation team began working on ten other projects with over a dozen partner organizations and completed phase one of a new science-based, Conservation Strategy that will guide us in protecting land for the next decade.

As many of you know, because your arms are sore and your hands are dirty from volunteering, the Trust also manages 23 conservation areas and monitors and defends 32 conservation easements. To those of you who dig and plant and weed and count nests and monitor and restore properties and help us envision the future- thank you! Improving access on key lands has been a large undertaking. This past year volunteers helped us with trail improvements, parking and interpretive signs at Guemes Mountain and Barr Creek. Our goal is to enable people to enjoy these fabulous places while ensuring that we tread lightly on the land so that future generations will also enjoy them. Over 250 volunteers assisted the Trust in these and other volunteer actions. The Trust also works with other conservation groups on stewardship. In the past year our professional stewardship staff monitored and updated management plans on 14 properties owned by The Nature Conservancy in the Skagit River Watershed.

One of our goals is to cultivate a community appreciation of conservation. Partners and members helped us conduct property tours and educational events. We assisted other groups to use our properties for their educational use and scientific study. Volunteers helped us raise

money to save land, served on committees, renovated our office and garden, and helped photograph our progress...our hard working board included. (Bob Boudinot's parting gift as board president was to lead the renovation of our first floor bathroom). Staff and board participated in dozens of collaborative community planning events, helping to frame and develop the future of the Skagit so that conservation is a key element.

Our financial snapshot on page 3 shows that we are heading in the right direction, with more land

protected each year and the financial stability to manage these lands in perpetuity. None of this would be possible without our members and partners. On behalf of all the board and staff, thank you so much for helping to leave a natural legacy here in the Skagit.

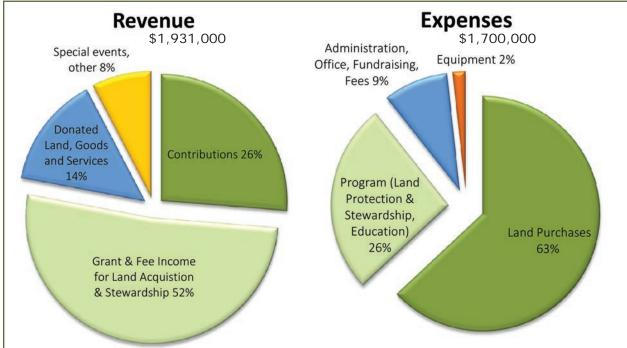
Molly Doran, Executive Director

Mory D-

Brenda Cunningham, President, Board of Directors

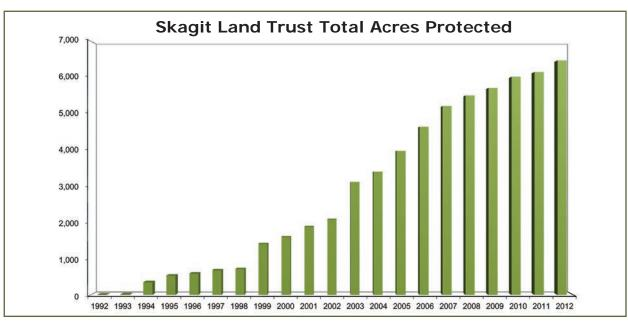
Grende Camplem

Skagit Land Trust 2013 Annual Report



Notes: \$62,000 was also added to steward reserve funds to help manage lands in perpetuity. \$257,100 was additionally expensed for building demolition. Our 990 is available on request and is posted on GuideStar.

Lands Protected					
Freshwater Shoreline Miles	Saltwater Shoreline Miles	Intertidal Feet	Wetlands Acres	Forest Acres	Farmland Acres
26	2.3	532	674	4259	665
				Total Acres Protected 6,481	

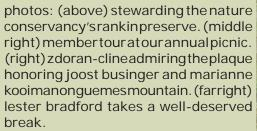


photos: (top left to right) visiting the cascadian farm conservationeasementwithmembers; stewardingthenature conservancy's trillium preserve.















Skagit Land Trust 2013 Annual Report



return service requested

Non-Profit Org. U.S. Postage Paid Mount Vernon, WA Permit No. 195

PO Box 1017 1020 S Third Street Mount Vernon, WA 98273 www.skagitlandtrust.org



SAVING LAND FOR TOMORROW

